

# Board of County Commissioners Work Session

PLANNING & DEVELOPMENT SERVICES

JANUARY 25, 2022

www.skagitcounty.net/SMP



# Outline

Click to add text

Process: 2016 & 2021 Updates
Changes to SMP
Public Comments
Planning Commission Recorded Motion
Next Steps

Samish Bay Photo: Gill

## SMP Update Process

#### 2011

May - July – Visioning Workshops

Sep – Dec - Shoreline Advisory Committee

#### 2012

- Jan-June Shoreline Advisory Committee
- Mar Dec Planning Commission
- May First SMP Working Draft Released
- May Joint SAC and PC meeting
- June Informal comment period





## SMP Update Process (continued)

#### 2013

Feb – SMP draft Ecology preliminary review released

Mar – July – Planning Commission

May – June 2013 Open Houses

#### 2014

Jan - July – Planning Commission Staff work on PC recommendations

#### 2015

Mar – June – Planning Commission Staff work on revisions for final PC review





## SMP Update Process (continued)

#### 2016

Planning Commission study sessions

Revised SMP draft released PC held public hearing

Comment period ended PC deliberations

PC issues recommendations on SMP

PC recommendations presented to Board of County Commissioners





## SMP Update Process

### Part 2

**2021** Complete SMP draft

Online Open House website


Monthly online public meetings held

Planning Commission study sessions

Working DRAFT SMP available

SMP PC and public review draft out for public comment

PC held public hearing



COUNT

UPDAT

## SMP Update Process

### Part 2

#### **2021** (continued)


Response to comments prepared and presented

Planning Commission study sessions

**Planning Commission deliberations** 

Recommendations and recorded motion

Transmitted to the Board of County Commissioners





### Changes to the SMP - Highlights

# Key changes to the SMP

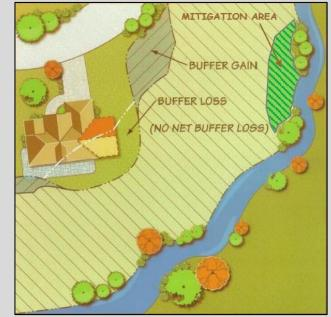
- Consistency with State laws
  - Definitions, exemptions, uses, administration
- Integration of critical areas regulations
  - Consistent with most recently adopted CAO
  - 2018 Ecology wetland guidance incorporated





## Key changes to the SMP, cont.

- Flexibility for pre-existing uses and structures
  - Allows repair, replacement, and minor expansion
- Administrative approval process
  - Administrative buffer reduction and administrative variance are included
- Exemptions for existing agriculture
  - Consistent with existing State law and Voluntary Stewardship Program



# Key changes to the SMP, cont.

- Dock standards for new structures, flexibility for existing structures
  - Standards for new structures are consistent with State law
  - Flexibility for existing structures to modify size and shape
- Shoreline environment designation mapping improvements
  - Overall improvements to mapping to the parcel level
  - Removed Judy Reservoir from jurisdiction per PUD/Ecology agreement
  - Revised Guemes Island and Upper Skagit floodway per PC recommendation







# Public Comments

From Guemes to Cypress Photo Leah Forbes

### Comments received

### Online open house portal

Verbal at virtual public hearing

Written hard copy mailed

SKAGIT SHORELINE COUNTY MASTER PROGRAM

### Comments received

87 written comments received electronically through the Online Open House portal and via hard copy

11 verbal comments received during the virtual public hearing





## Comments received


SKAGIT COUNT

UPDATE



#### Comment topics generally included:

- Lake Cavanaugh docks and setbacks
- Aquaculture net pens
- Climate change and sea level rise
- Shoreline buffers
- Shoreline stabilization
- Vegetation conservation
- No net loss
- Variances
- Drinking water impacts
- Tribal treaty rights
- Public access
- Flood hazards



### Planning Commission Recommendation

Final action on November 30, 2021

## Recorded Motion

Adopted unanimously on November 30, 2021

Findings – Reasons for action and record of process

- Importance of aquaculture, natural resource industries, Diking & Drainage Districts to Skagit County
- Respect for private property, local stewardship and knowledge of the land
- Boat lift canopies and dock safety
- Floating homes as an option for future housing
- Redevelopment of lawfully established structures
- Process dates, materials, meetings, public participation, etc.



# Record Motion (Continued)

#### Recommendations

- Remove the Open Space Concept Plan from the SMP Public Access Plan
- Dike and drainage district authority
- Eliminate permeable boat lift canopies and allow 6' dock widths
- No substantial development permit for low impact roads to access forest practices
- Less than 25% buffer reduction would not be reviewed as a Shoreline Variance
- Prohibition of nonnative finfish net pen aquaculture
- Sign lighting should be directed away from critical areas
- Minimizing lot coverage to 10 percent in the Rural Conservancy environment on new lots
- Early involvement of state and tribal authorities regarding archaeological resources
- Extending the review distance for critical area indicators





### Next Steps in Review

# Local Adoption

**Board Review** 

- Work Sessions, Deliberation and Possible Action\*
- Scheduled Meetings: January 25, February 7, and March 1
- Substantive changes outside the scope of the public review draft it may require new comment period (SCC 14.08.090)

County sends locally approved SMP along with all required submittal materials to Ecology for review and action.

\* New SMP is not in effect until State approval



## State Review and Adoption

- Department of Ecology will review the local submittal
- Once complete, Ecology will provide a 30-day comment period/public hearing
- Skagit County will provide response to the comments, as requested by Ecology
- Ecology will then issue a conditional approval letter, that will outline required and recommended changes to the SMP submittal packet

Skagit County will consider the options moving forward and

- Agree to the proposed Ecology changes by written notice; or
- Submit an alternate proposal to Ecology for consideration





Questions and Answer www.skagitcounty.net/SMP

