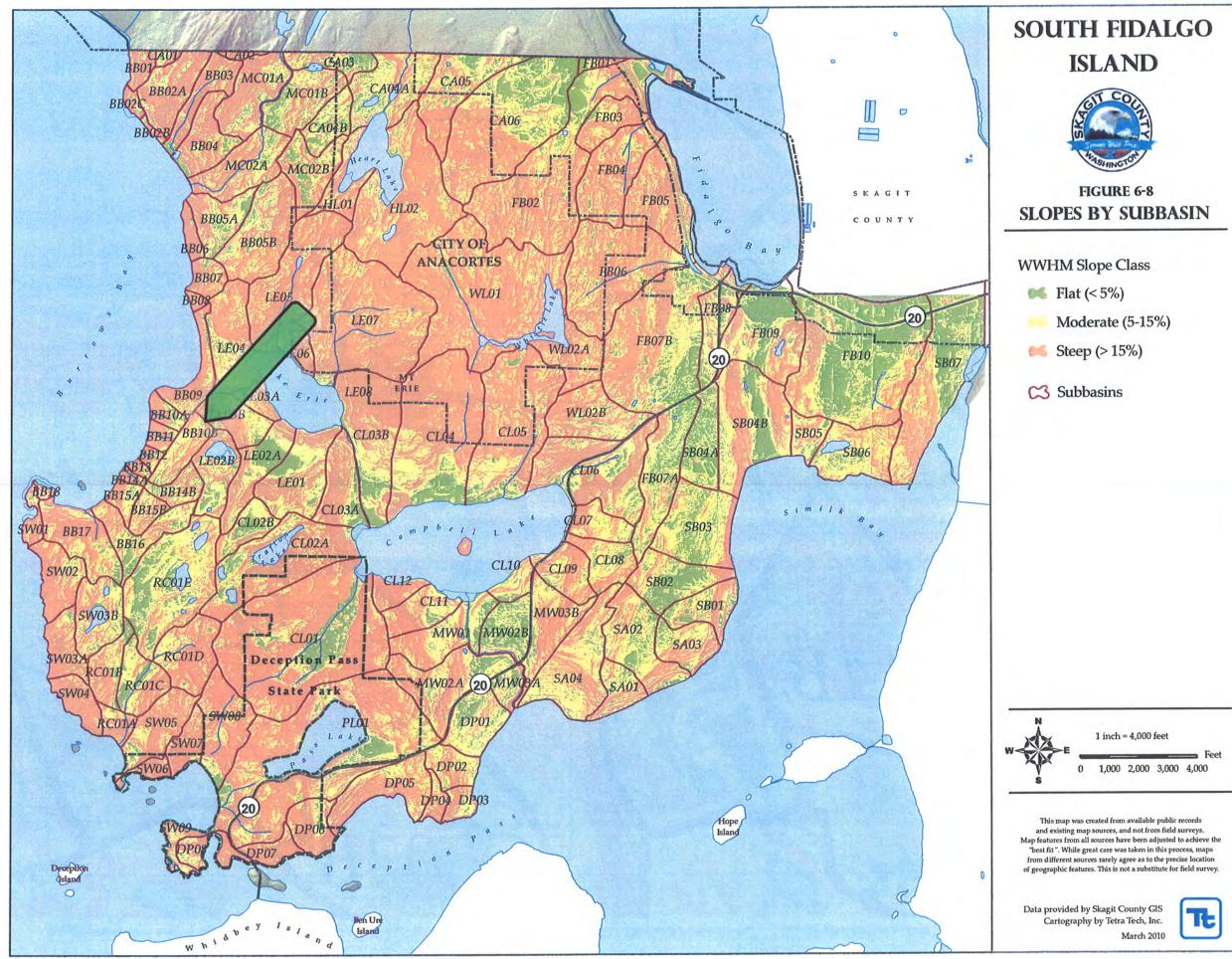
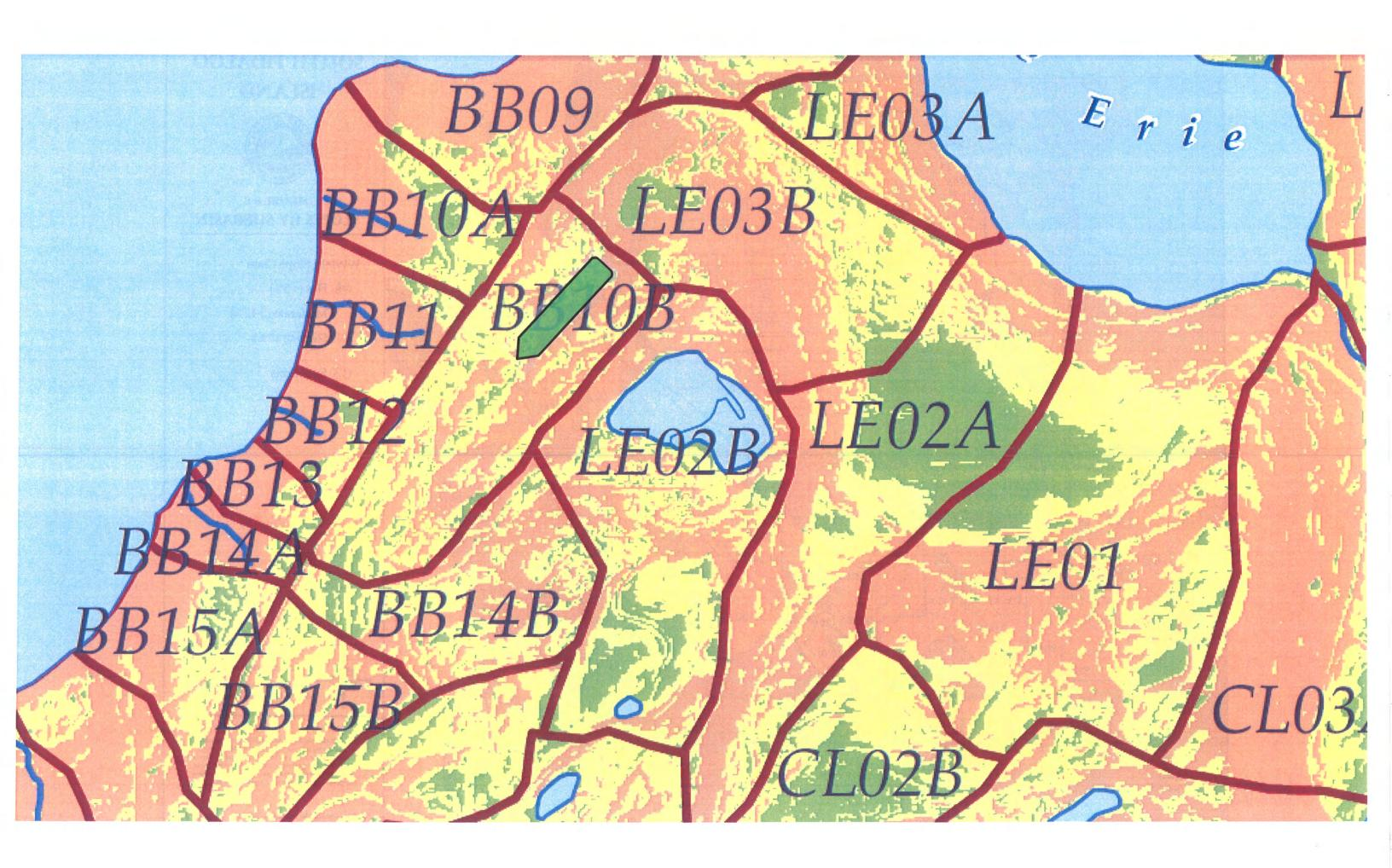
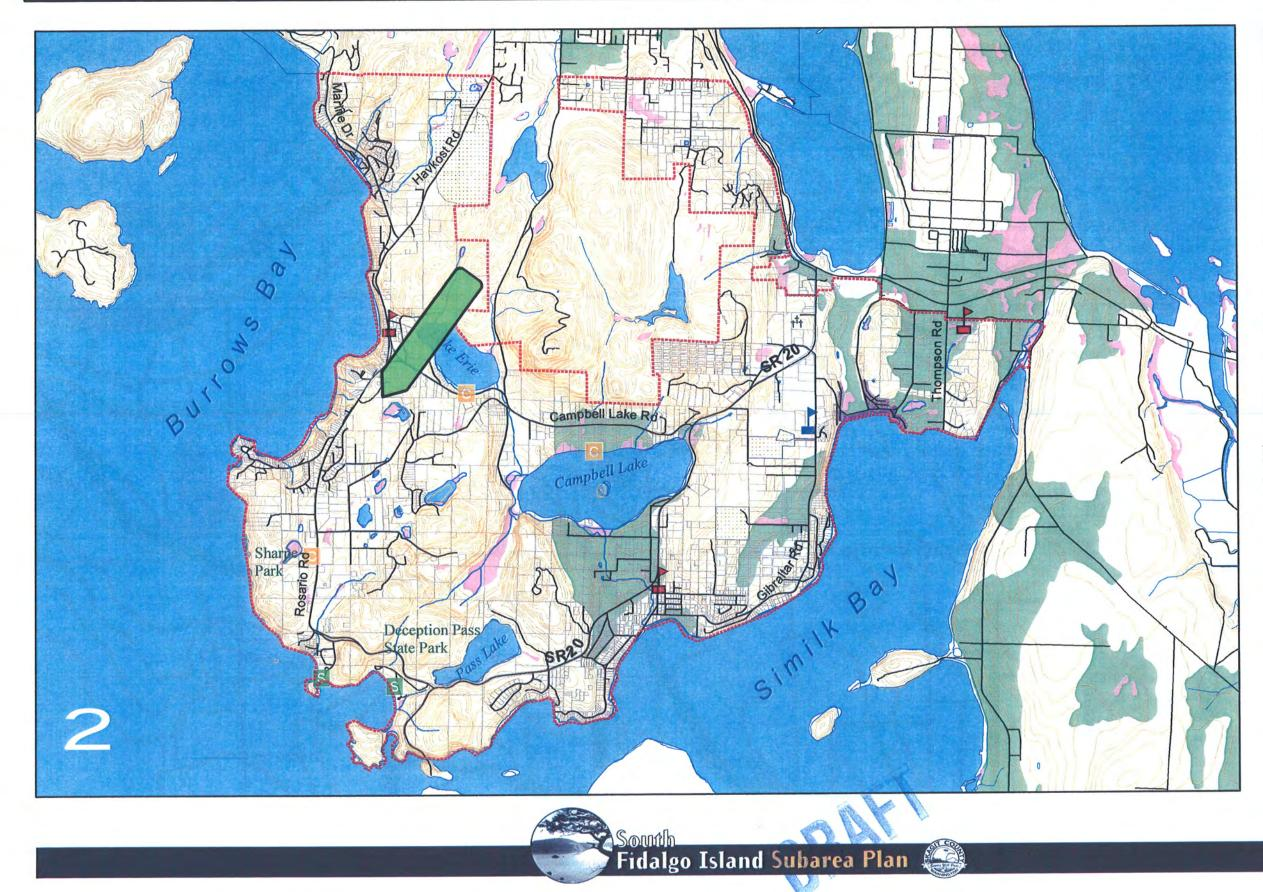
South Fidalgo Island Stormwater Management Plan, July 2010





## NATURAL ENVIRONMENT




## Legend

 Water

 Wetlands

 Hydric Soils

 Fidalgo Mineral Overlay



Fire Stations



Fidalgo Parcels

// Roads

20 ft Contours

Fidalgo Island Subarea

0 850 1,700 3,400 5,100

All mapping information supplied by Skagit County, Department of Natural Resources, and Department of Ecology, and may not reflect actual or current conditions. Information has not been verified.

MAP DATE: MAY 2005



720 Third Avenue, Suite 1200 Seattle, WA 98104

> 206/505-3400 Fax 206/505-3406

